

SAVE DATE/TIME: 4/2/2024 8:45:52 AM

C:\USERS\CHI94451\APPDATA\LOCAL\PROJECTWISE\WORKDIR\MOTT-USE-PW-14\D0672567\507109743_BARNEGAT LANE TRAFFIC CALMING_PROPOSED WORK-RF-C.DWG

					LAWRENCE PLEVIER NJ PROFESSIONAL ENGINEER LIC. No. GE47485			Designed	BWC		
								Drawn	BWC		
								Dwg check	LP		
						Date	Scale at ANSI		Status PRE		
					Project Number	B/O	Total	Drawing Numl	ber		
)ate	Drawn	Description	Ch'k'd	App'd	507109743-001						0

 TRAFFIC CALMING SPEED HUMP 12' LENGTH X 3" ± 1/2" THICKNESS WIDTH SHALL BE WIDTH OF ROADWAY LESS 1' ON EACH END 	
SPEED HUMP SIGNAGE, TYP. HOUSE # 1072 GARAGE SLATE CURP BEACH DUNE FENCE	
ELGIAN BLOCK (URB 15+00 GR. 2.78 CK GRABE GAT LANE CK GRAVEL DRIVEWAY EDGE OF PAVEL OF BEAGH DUNE FENCE CURB SPEED HUMP ADVANCE WARNING MARKINGS RELOCATE EXISTING SIGNAGE AS NEEDED	
<u>N 13+36 TO 15+56</u> <u>ED HUMP PLAN</u> SCALE: 1" = 30'	
TRAFFIC CALMING SPEED HUMP 12' LENGTH X 3" \pm 1/2" THICKNESS WIDTH SHALL BE WIDTH OF ROADWAY LESS 1' ON EACH END HOUSE # 1038 GARAGE SPEED HUMP SIGNAGE, TYP.	
UP BT38 GRAVEL DRIVEWAAY GRAVEL DRIVEWAAY GRAVEL DRIVEWAAY CROSSWALK CRO	29+00
SPEED HUMP ADVANCE WARNING MARKINGS HOUSE # 1041 RELOCATE EXISTING SIGNAGE AS NEEDED	
N 25+13 TO 28+44 ED HUMP PLAN SCALE: 1" = 30'	

Title BARNEGAT LANE TRAFFIC CALMING IMPROVEMENTS PROJECT SPEED HUMP LOCATION PLAN SHEET 1 OF 2

C101

Eng check

Approved

Rev

Coordination LP

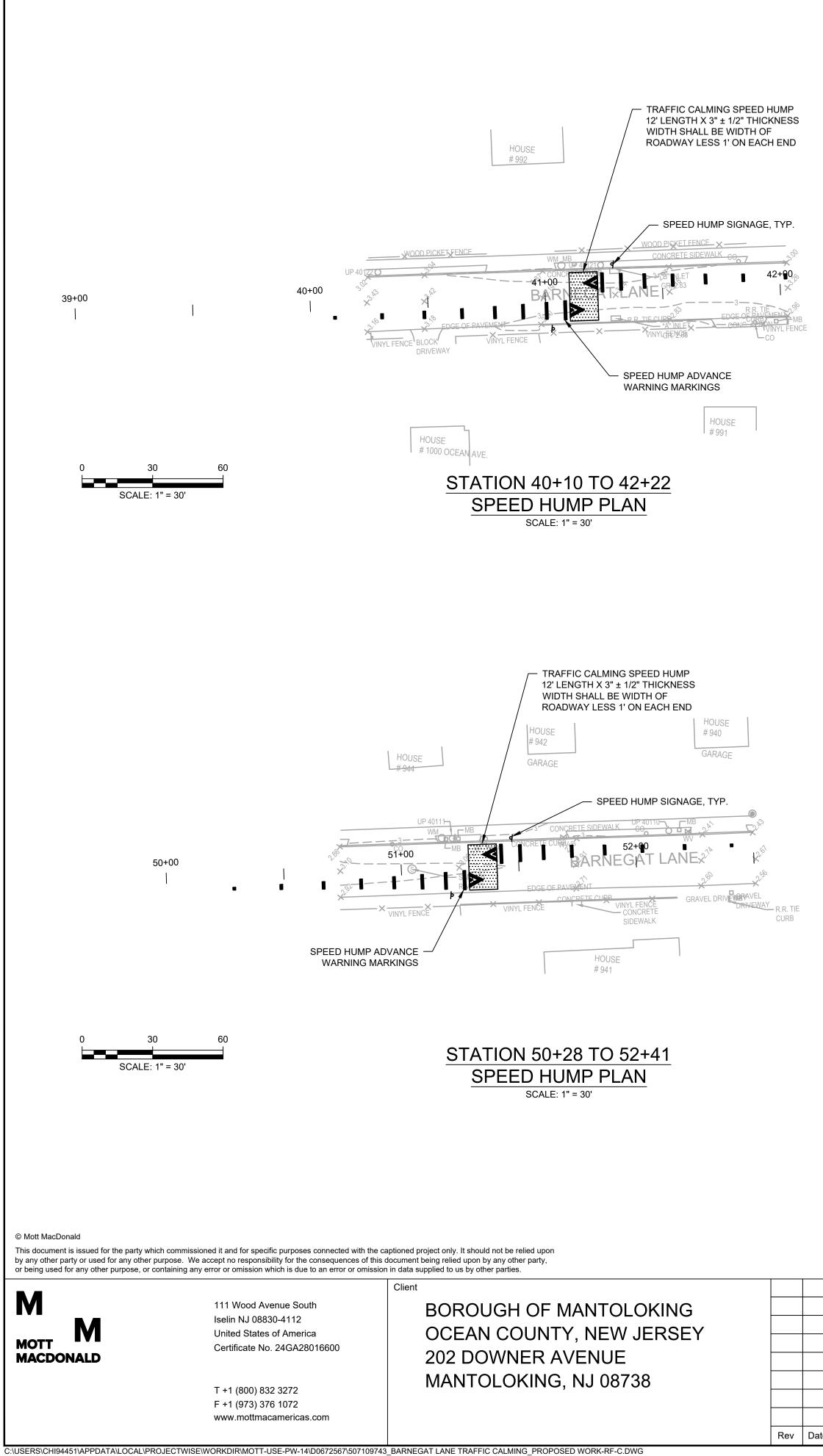
Rev0

LP

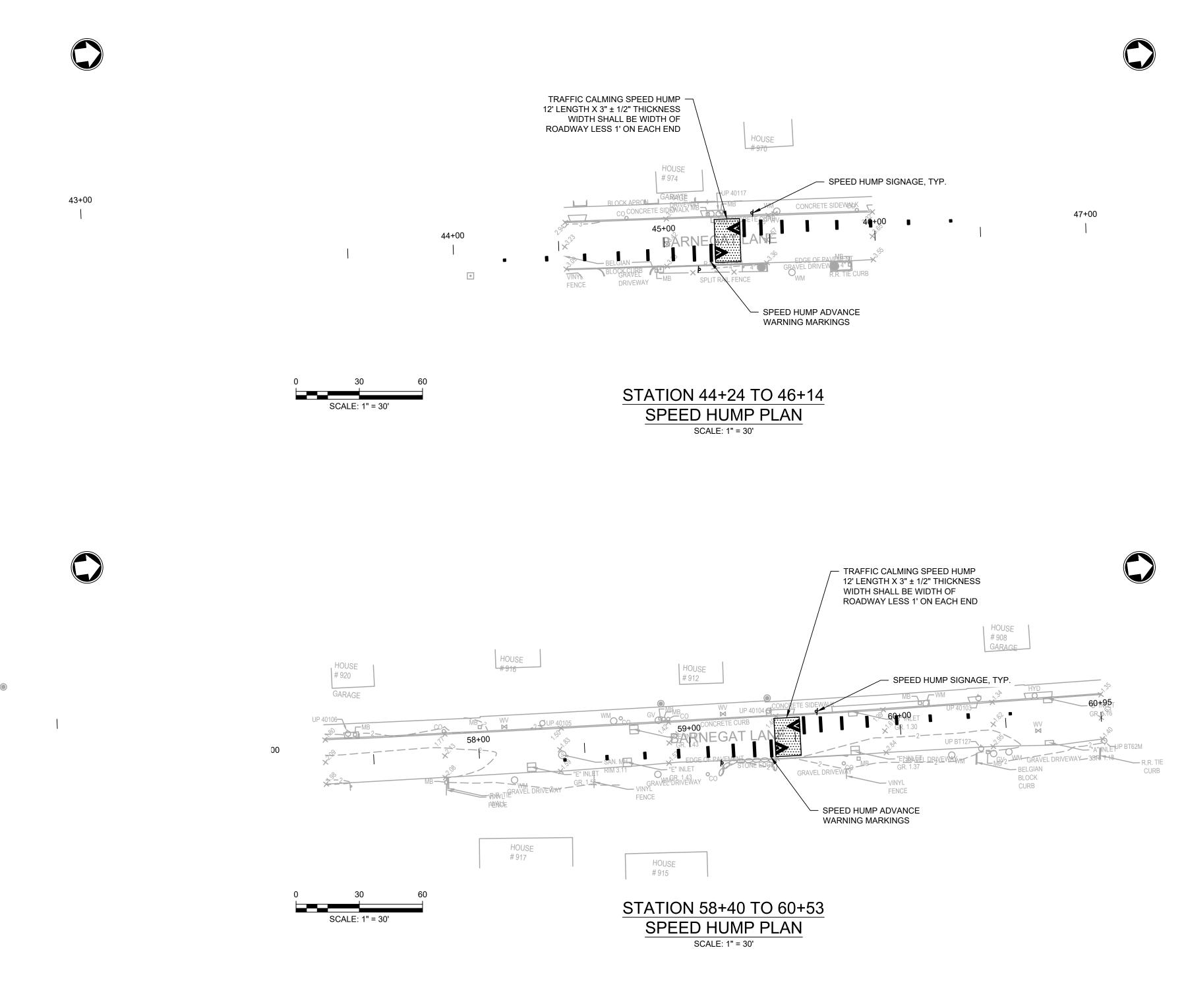
LP

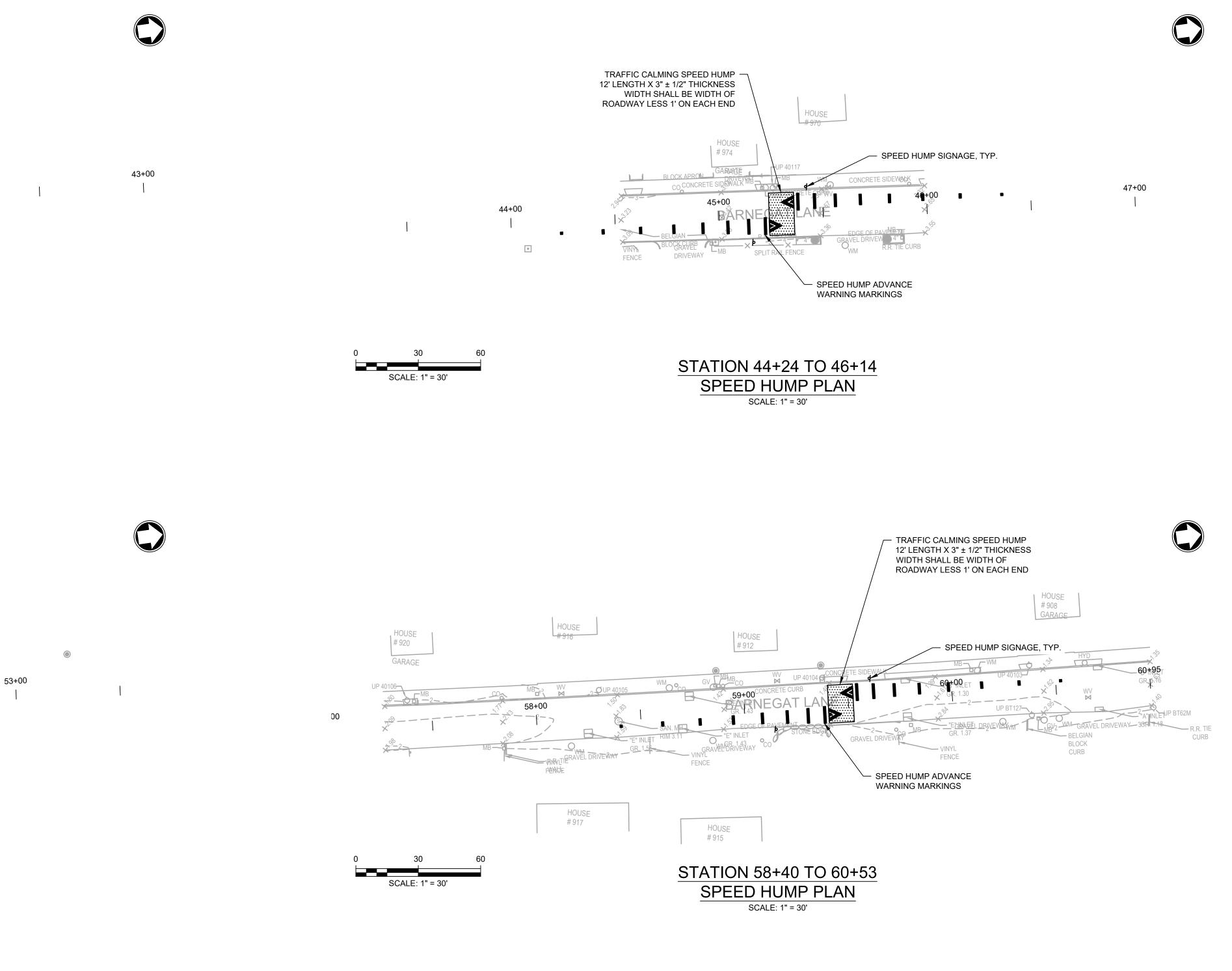
Security

STD



SAVE DATE/TIME: 4/2/2024 8:45:52 AM





					LAWRENCE PLEVIER			Designed	BWC		
					NJ PROFESSIONAL ENGINEER LIC. No. GE47485		Drawn	BWC			
								Dwg check	LP		
						Date	Scale at ANSI		Status PR	E	
Date	Drawn	Description	Ch'k'd	App'd	Project Number 507109743-001	в/о 1	Total	Drawing Num	ber		C

Title Eng check I P BARNEGAT LANE TRAFFIC CALMING IMPROVEMENTS PROJECT Coordination LP SPEED HUMP LOCATION PLAN LΡ Approved SHEET 2 OF 2 Rev Security STD Rev0

C102